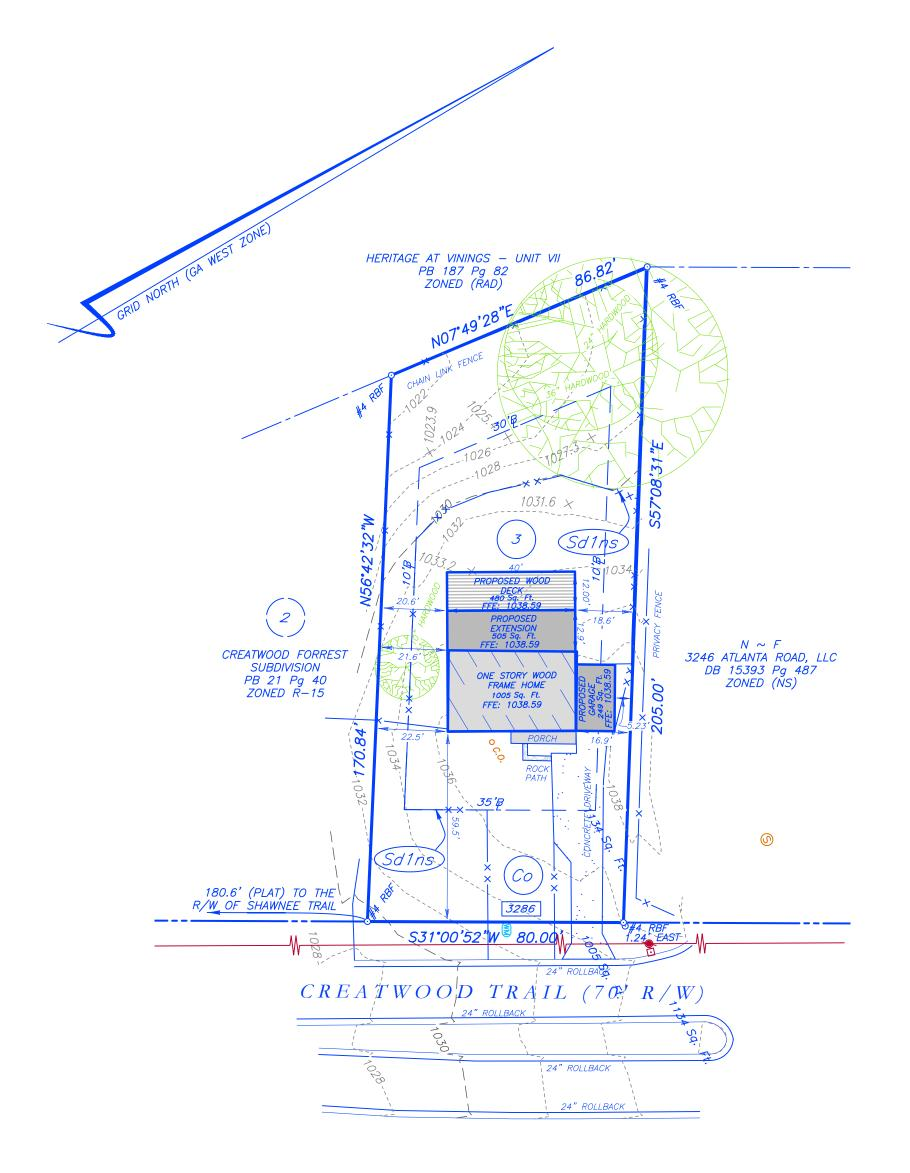


EROSION CONTROL NOTE

ALL TEMPORARY/PERMANENT STABILIZATION PRACTICES ARE TO BE IN ACCORDANCE WITH THE MANUAL FOR EROSION AND SEDIMENT CONTROL IN GEORGIA.





SITE DATA CARLYLE NEWTON & DEANA NEWTON DB 15765 Pg 5850 0.342 ACRES

14,692 Sq. Ft.

EXISTING IMPERVIOUS AREA: 1,591 SQFT PROPOSED IMPERVIOUS AREA: 249 SQFT TOTAL IMPERVIOUS AREA: 1,840 SQFT PERCENT IMPERVIOUS AREA = 13.53% SCALE: 1" = 30'

GENERAL NOTES

A LEICA ROBOTIC TOTAL STATION TS12 R1000 P5" WITH A CARLSON SURVEYOR 2 DATA COLLECTOR WITH CARLSON SURV CE SOFTWARE WERE USED TO OBTAIN THE ANGULAR AND LINEAR MEASUREMENTS USED IN THE PREPARATION OF THIS PLAT.

THIS PLAT HAS A HORIZONTAL CLOSURE CALCULATED TO BE 1:163,059.

THIS PROPERTY IS NOT LOCATED IN A 100 YEAR FLOOD HAZARD AREA BASED ON THE FLOOD INSURANCE RATE MAP FOR THIS AREA. THE MAP NUMBER FOR THIS AREA IS 13067C0207J, AND THE DATE OF SAID MAP IS OCTOBER 5, 2018. THIS DETERMINATION WAS MADE BY GRAPHICALLY DETERMINING THE POSITION OF THIS SITE ON SAID FIRM MAPS UNLESS OTHERWISE NOTED.

A TITLE INSPECTION WAS NOT PERFORMED AS PART OF THIS SURVEY. EASEMENTS OR OTHER MATTERS OF TITLE MAY EXIST IN THE PUBLIC RECORD BUT ARE NOT SHOWN HEREON.

UTILITIES SHOWN ARE BASED ON READILY VISIBLE ABOVE GROUND EVIDENCE. UNDERGROUND UTILITIES MAY EXIST ON THIS SITE AND ARE NOT SHOWN

THIS FOLLOWING SETBACKS APPLY TO PROPERTIES ZONED R-15 (RESIDENTIAL) PER CITY OF SMYRNA ZONING ORDINANCES.

> FRONT SETBACK SIDE SETBACK 10 FEET REAR SETBACK 30 FEET

VERIFY THIS SETBACK INFORMATION WITH THE APPROPRIATE ZONING AUTHORITIES FOR SAID MUNICIPALITY.

THE PURPOSE OF THIS VARIANCE PLAT IS TO REDUCE THE SIDE SETBACK FROM 10 FEET TO 4

OWNER'S **ACKNOWLEDGEMENT**

THE OWNER OF THE LAND SHOWN ON THIS PLAT ACKNOWLEDGES THAT THIS PLAT WAS MADE FROM AN ACTUAL SURVEY AND DEDICATES TO THE USE OF THE PUBLIC FOREVER ALL DRAIN EASEMENTS HERON SHOWN FOR THE PURPOSE AND CONSIDERATION EXPRESSED.




Donald L Perryman Level II Certified Design Professional

CERTIFICATION NUMBER ISSUED: 01/24/2018

0000004497


EXPIRES: 01/24/2021

I CERTIFY AS THE PLAN DESIGNER THAT I HAVE VISITED THE SITE PRIOR TO THE DESIGN OF THE ES&PC PLANS



#4437





AHMED SAHRA

Sheet 1 of 1